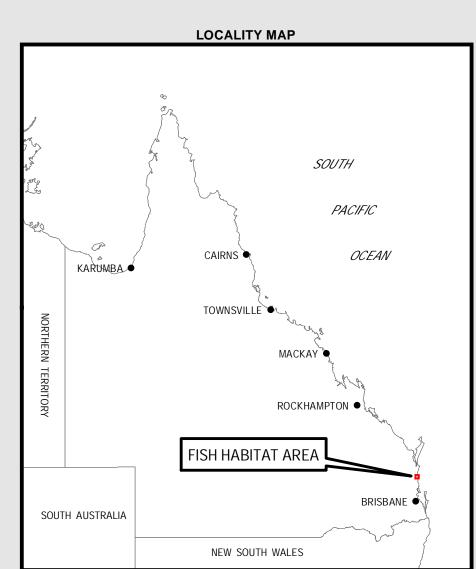


GEOCENTRIC DATUM OF AUSTRALIA - 1994





NOOSA RIVER FISH HABITAT AREA

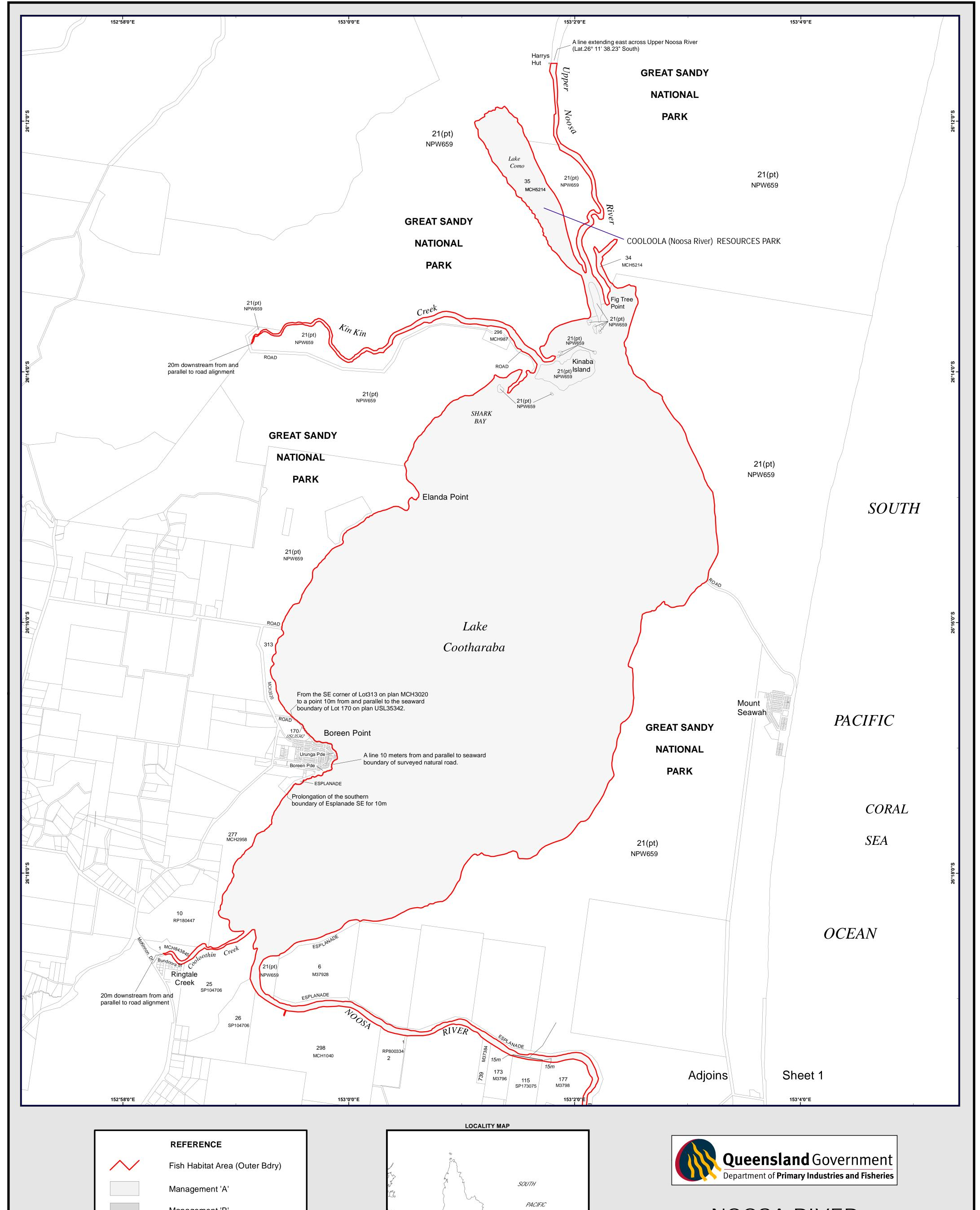
OUTER BOUNDARY


© The State of Queensland, Department of Primary Industries and Fisheries 2008 BASE MAP derived from the Digital Cadastral Data Base (02 DEC 2006) supplied by, and reproduced with the permission of, the Department of Natural Resources and Water, Brisbane. Gazetted :- 28 March 2008

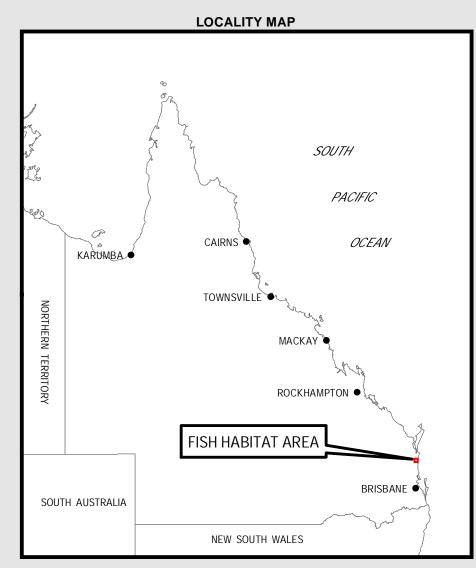
Revision 2 - Sheet 1

1:100000 MAP REFERENCE 9545

PLAN NUMBER FHA-051







NOOSA RIVER FISH HABITAT AREA

OUTER BOUNDARY

© The State of Queensland, Department of Primary Industries and Fisheries 2008

BASE MAP derived from the Digital Cadastral Data Base (02 DEC 2006) supplied by, and reproduced with the permission of, the Department of Natural Resources and Water, Brisbane.

Gazetted: - 28 March 2008

Revision 2 - Sheet 2

1:100000 MAP REFERENCE 9545 FHA-051